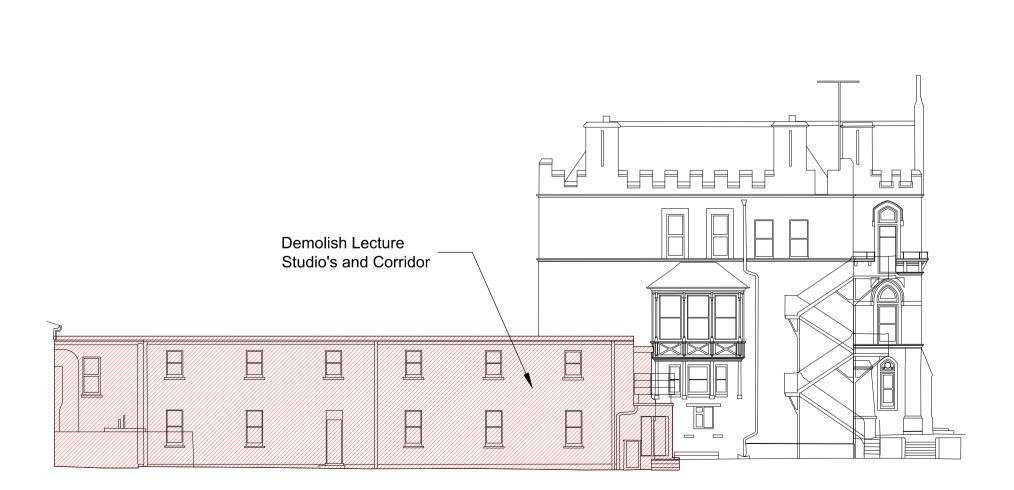


EXISTING (NORTH) FRONT ELEVATION A & K PROPOSED DEMOLITION WORKS SCALE 1:200



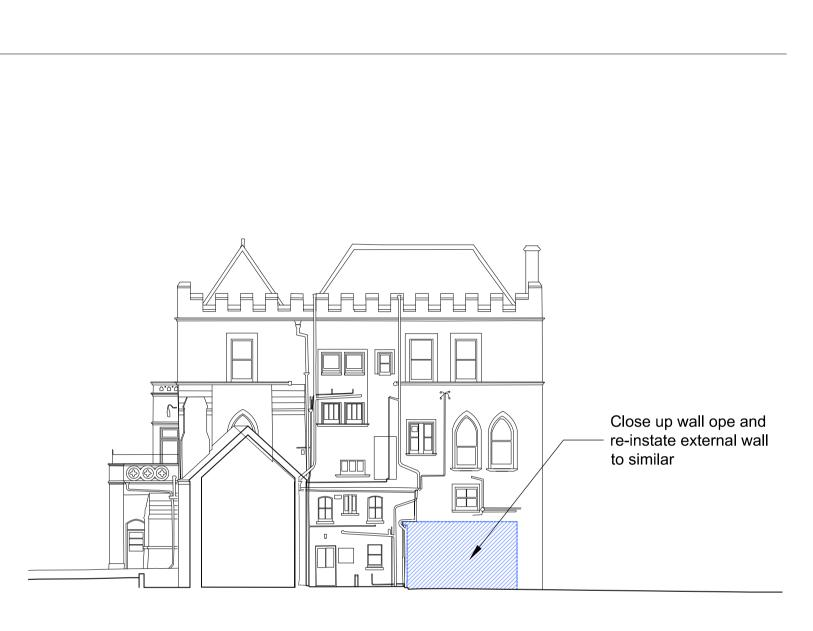
EXISTING (SOUTH) COURTYARD ELEVATION A PROPOSED DEMOLITION WORKS SCALE 1:200



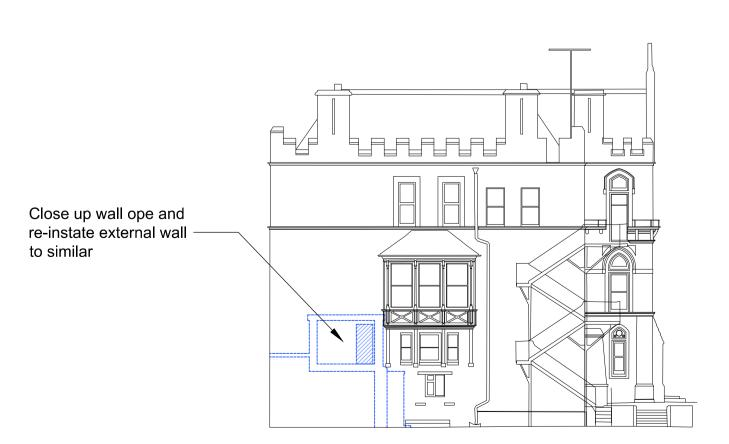
EXISTING (EAST) SIDE ELEVATION J & L PROPOSED DEMOLITION WORKS SCALE 1:200



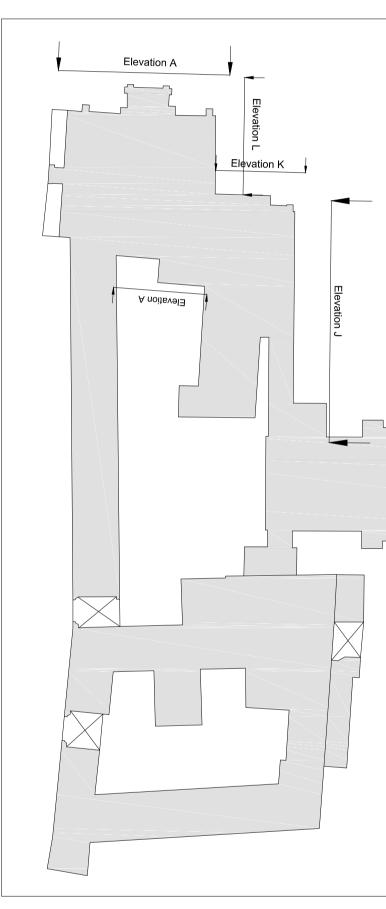
FRONT (NORTH) ELEVATION A & K PROPOSED RE-INSTATEMENT WORKS SCALE 1:200



COURTYARD (SOUTH) ELEVATION A PROPOSED RE-INSTATEMENT WORKS SCALE 1:200



(EAST) SIDE ELEVATION J & L PROPOSED RE-INSTATEMENT WORKS SCALE 1:200



ROEBUCK CASTLE ELEVATION KEYPLAN SCALE 1:500

